

# VISIT RAINIER

the official site of mt. rainier tourism





# W E L C O M E T O







### WELCOME

We look forward to working with you and to welcoming you to The Mountain, Mt. Rainier! We're here to facilitate qualified media with fact checking, images and arrangements.

In the following pages, you'll find basic press materials as well as press releases highlighting key attractions and events within and around Mt. Rainier National Park. We're currently developing a photo library and, in the meantime, we're happy to provide images in the format you require on an as needed basis.

If you are not currently on our Media Distribution List and would like us to add you, please email your name, title, media outlet (or media outlets), and your e-mail address via the contact below.

If you are on assignment, planning a visit to the Mt. Rainier region and in need of accommodations, please contact us with as much advance notice as possible.

For assistance with fact checking, media stays, photography and other support, please contact:

JULIE JOHNSON

Public Relations for Visit Rainier Phone: 253-347-1414

Email: JULIEJOHNSON@VISITRAINIER.COM





# **OUR MISSION**

Visit Rainier is a non-profit, non-membership organization. It is funded by lodging taxes from Pierce County, and the city of Enumclaw. The Mission is to establish the Rainier region as the preferred mountain destination for selected market segments in Pacific Northwest urban centers, the western United States and some national and international markets. Enhance tourism revenue in the Rainier region by increasing multi-night stays in the region throughout the year.

MARY KAY NELSON

Director, Visit Rainier





JOYTEVIS
Group Sales Coordinator
Northwest Trek Wildlife Park




# ABOUT US

With the Northwest's singular natural icon as its centerpiece, the Mt. Rainier region is comprised of some 2,800 square miles including one national park as well as portions of seven wilderness areas, three national forest areas, and picturesque mountain communities.

Visit Rainier is the official tourism resource for the Mt. Rainier region.

The website www.visitrainier.com provides a comprehensive set of activity ideas, accommodations and travel planning tools.







### DEMOGRAPHICS



Married or with partner
Children over 10 years old, or no children
Discretionary income
College graduate
Internet-savvy
Environmentally conscious
Outdoor enthusiast

\$75,000-\$100,000

51% WOMEN



GENDER WEBSITE USER



49%

42% stay overnight in the park or within 30 miles of the park

Average group size is 3

Average length of overnight stay is 2.5 nights

61% are from Washington State

5% are international visitors with the exception of 36% from Canada



# VISIT RAINIER

the official site of mt.rainier tourism





### EDITORIAL CALENDER

### **January**

#### **AD DEADLINE 1 DEC**

MLK Day 18th / Fee-Free Day •
Snowplay Area • Snowshoeing •
Family Winter Fun

### March

#### **AD DEADLINE 1 FEB**

Mt. Rainier Railroad Bunny Express •

Northwest Trek • March 2<sup>nd</sup> Mt. Rainier NP Birthday • Easter •

Spring Skiing • Mt. Tahoma Trails

### May

#### AD DEADLINE 1 APR

Road Openings • Remove Tire Chains! •

Mt. Rainier Railroad Mother's Day Ride • Memorial Day • Campgrounds

Open • Geocache - May 27<sup>th</sup> Release •

Rainier Film Festival • Mother's Day • Paradise Inn Opens •

Mt. Rainier Railroad Season Starts

### July

#### **AD DEADLINE 1 JUN**

Summit Dinners/Gondola • Horseback Riding at Crystal • Hiking
• King County Fair • Paradise •

Top 10 Summer • Mountain Biking • Drive Tours • Wildflowers • Summer Family Fun

### **September**

#### **AD DEADLINE 1 AUG**

Top 10 Fall • Mt. Rainier Railroad Pumpkin Express • Ohanpecosh • Girlfriend Getaways •

Geocache - Sept 16<sup>th</sup> Release • Fall Color / Road Trips • Foraging • National Public Lands Day / Fee-Free 24<sup>th</sup>

### November

#### AD DEADLINE 1 OCT

Wine Festival • Ski Season Opens • Chains/Roads • Roads Close • Veterans Day 11th / Fee-Free Day • Thanksgiving

### **February**

#### **AD DEADLINE 1 JAN**

Enumclaw Wine & Chocolate • Valentine's Day •

Summer Vacation Plans • Gondola Rides •

Cross Country Skiing • Spas • Weddings • President's Day

### **April**

#### **AD DEADLINE 1 MAR**

Backcountry Camping Signup • Road Openings •
25%-off Specials • Carbon River Biking • Spring Hikes • Top 10
Spring • NPS Week/Fee-Free 16<sup>th</sup>-24<sup>th</sup>

### June

#### **AD DEADLINE 1 MAY**

Waterfalls • Wildflower Watch • Northwest Trek •
Recycled Spirits of Iron Park • Father's Day •
Mt. Rainier Railroad Father's Day Ride •
Paradise Inn Brunch • Hiking with Dogs •
Sunrise Opens • Carbon River

### **August**

#### **AD DEADLINE 1 JUL**

Perseids • NPS Summer Programs •
NPS 100<sup>th</sup> B-Day / Fee Free 25<sup>th</sup>-28<sup>th</sup> •
Zipline Northwest Trek • Trail Running •
Sunrise • Chinook Byway • Photo Hotspots

### **October**

#### **AD DEADLINE 1 SEPT**

Northwest Trek Hoot-n-Howl •

Top 10 Fall Hikes •

Mt. Rainier Railroad Pumpkin Express •

Top 10 Fall • Longmire - Year-Round

### **December**

#### **AD DEADLINE 1 NOV**

Mt. Rainier Railroad Santa Express • Snowplay Opens • Top 10 Winter • Christmas • Skiing




### VISIT RAINIER

the official site of mt.rainier tourism



### VISIT RAINIER

the official site of mt.rainier tourism




### VISIT RAINIER

the official site of mt.rainier tourism



### VISIT RAINIER

the official site of mt.rainier tourism





### IMAGES + VIDEO

#### **IMAGE LIBRARY**

We have made a select number of hi-resolution photographs available through our website. These photos are to be used solely for editorial use promoting the Mt. Rainier area.

For assistance in obtaining photography, contact Julie Johnson, Public Relations, at (253) 347-1414 or email <u>JULIEJOHNSON@VISITRAINIER.COM</u>.

#### **B-ROLL FOOTAGE**

Need captivating imagery to go with your feature on Mount Rainier? We are happy to provide b-roll footage to working members of the media to promote Mount Rainier as a travel destination. Footage is available to credentialed media members in digital format free of charge.

For assistance in obtaining footage, contact Julie Johnson, Public Relations, at (253) 347-1414 or email <u>JULIEJOHNSON@VISITRAINIER.COM</u>.

#### **USAGE POLICY**

All Visit Rainier website material and content is protected. Reuse or redistribution of website material for both commercial and non-commercial purposes requires permission from Visit Rainier. We welcome and encourage reuse, broadcast or distribution of materials, whether whole or in part. Written or oral permission is required and credit given in this format:

Content provided in whole or in part by Visit Rainier.

Photos other than those provided here must be pre-approved by Visit Rainier for use.



# MEDIA ASSESSMENT FORM

PLEASE SUBMIT COMPLETED FORM WITH ASSIGNMENT LETTER (IF APPLICABLE) TO:  $JULIE \ JOHNSON \ | \ \underline{JULIE JOHNSON@VISITRAINIER.COM}$ 

#### 1. PERSONAL DETAILS

LAST NAME	FIRST NAM	FIRST NAME						
ADDRESS								
CITY	STATE	ZIP	COUNTRY					
TELEPHONE	FAX							
EMAIL								
SPECIAL DIETARY RESTRICTIONS  GENDER: Female ( ) Male ( )  2. MEDIA/COMPANY DETA	ILS							
COMPANY NAME								
ADDRESS								
CITY	STATE	ZIP	COUNTRY					
TELEPHONE	FAX							
EMAIL								
WEBSITE								



ASSIGNMENT INFORMATION:
TITLE:
PUBLICATION OR PROGRAM FREQUENCY: Daily ( ) Weekly ( ) Biweekly ( ) Monthly ( ) Bimonthly ( )
CIRCULATION/# VIEWERS:
TARGET AUDIENCE: Travel Trade ( ) Consumer ( ) Others, Specify ( )
If consumer, please describe the focus of the publication:
AUDIENCE DEMOGRAPHIC INFORMATION (INCLUDE GOOGLE ANALYTICS, IF APPLICABLE):
FOCUS OF STORY (CHECK ALL THAT APPLY):
Cities ( ) Tour ( ) Pleasure ( ) Lodging ( ) Spas ( ) Girlfriends Getaway ( ) Wildflowers ( )
Adventure ( ) Outdoors ( ) Food/Wine ( ) Skiing ( ) Mtn. Biking ( ) Hiking ( )
OUTLINE SPECIFIC AREAS OF STORY FOCUS:
3. PROFESSIONAL DETAILS
Author() Photographer() Freelancer() Blogger()
If freelance, which publications do you write for on a regular basis? If writing for an on-line publication, please provide links to latest articles.
PRIOR STAYS IN AREA
DATE(S):
PLACES VISITED:
ARTICLES PUBLISHED:



# **DETAILS CONCERNING THIS VISIT** SPECIFIC PURPOSE OF VISIT; THEME OF ARTICLE: \_\_\_ ESTIMATED LENGTH/ON-AIR TIME OF THE PROPOSED COVERAGE: \_\_\_\_ ESTIMATED DATE OF PUBLICATION/BROADCAST: \_\_\_ DO YOU HAVE A BUDGET? Yes ( ) No ( ) DO YOU REQUIRE TRAVEL PLANNING ASSISTANCE? Yes ( ) No ( ) \* PROPOSED DATES OF TRAVEL:\_\_\_\_\_ PROPOSED DATES AND TIMES OF FLIGHTS:\_\_\_ COMPLIMENTARY TICKET ACQUIRED BY JOURNALIST: Yes ( ) No ( ) IF NOT COMPLIMENTARY, ARE YOU REQUESTING ASSISTANCE FROM US? Yes ( ) No ( ) \* Please let Visit Rainier know as soon as you have proposed dates in mind and we will try to accommodate your first choice. Also let us know where you will be immediately before and after your arrival to the area. HOTEL NUMBER OF OVERNIGHT STAYS:\_\_\_\_\_ Single Room ( ) Special Needs ( )\_\_\_\_\_ TYPE OF ACCOMMODATION: \_\_\_ 4. COMMENTS - FURTHER INFORMATION

\_\_\_\_\_ CONTACT: \_\_\_



#### **OVERVIEW**

With the Northwest's singular natural icon as its centerpiece, the Mt. Rainier region is comprised of some 2,800 square miles including one national park as well as portions of seven wilderness areas, three national forest areas, and picturesque mountain communities.

#### **DESTINATION ORGANIZATION**

VISIT RAINIER EXECUTIVE DIRECTOR: Mary Kay Nelson

**E-MAIL:** MaryKay@VisitRainier.com **WEBSITE:** <u>VISITRAINIER.COM</u>

#### **LOCATION**

Mt. Rainier is 68 miles south/southeast of Seattle, Washington, and 95 miles north/northeast of Portland, Oregon.

#### **GEOGRAPHY**

An active volcano that last erupted in 1854, Mt. Rainier dominates the Seattle/Tacoma landscape, rising some three miles from the lowlands and towering a mile and a half above the surrounding mountains. It is 14,411 feet tall — the tallest singular peak in the lower 48 states. It has the largest glacial system in the lower 48 states with 25 named glaciers. Carbon Glacier is the largest glacier by volume in the continental U.S., while Emmons Glacier covers the largest area of any glacier in the continental U.S. Mt. Rainier is part of the Cascades Range and forms a trine with Mount St. Helens and Mt. Adams. The region includes three important mountain passes: White Pass (4,500 feet above sea level), Cayuse Pass (elevation: 4,675 feet) and Chinook Pass (elevation: 5,430 feet). White Pass is the only one to remain open year round.

#### **ACCOMMODATIONS**

Lodging options in the Visit Rainier region are plentiful. They include historic inns within Mount Rainier National Park, historic lodges in Mineral and Ashford, hotels resorts, hotels, spas, mountain vacation retreats and vacation home rentals, bed and breakfasts, cabins, a tree house, and more in Ashford, Greenwater, Crystal Mountain, Enumclaw and other surrounding communities.

#### **SHOPPING AND DINING**

Restaurants, cafes, espresso stands, outfitters, gift shops, grocery stores, u-pick farms and more can be found in the communities surrounding the mountain. Within the park, there is a restaurant at the National Park Inn, Longmire and inside Paradise Inn. Snacks and gift shops are located at Longmire, Sunrise and Paradise.

#### **ACCESS TO MOUNT RAINIER**

HIGHWAY 706 – Travels from Ashford to the park's Nisqually entrance in the southwest corner of the park. Highway 706 can be accessed by Highway 7 to the west or, in the summer, via Skate Creek Road to the south. Access Longmire and Paradise from this entrance. The road inside the park from Longmire to Paradise is open daily. During winter a gate at Longmire closes uphill traffic to Paradise each night.

**STATE ROUTE 410/CHINOOK PASS** – 107-mile SR 410, also called the "Stephen Mather Memorial Parkway," includes the Chinook Scenic Byway. It begins at SR 167 in Sumner and travels southeast through the park to where it meets US 12 in Naches. Closes during the winter months due to snowfall.



**US HIGHWAY 12/WHITE PASS** – approaching from the south side of Mount Rainier National Park. East from Morton, Randle and Packwood or west from Naches. Close access to the Ohanapecosh area of the park.

CARBON RIVER ROAD - The Carbon River entrance is reached via the Carbon River road, off State Route 165.

**STEVENS CANYON ROAD** – A 19-mile road inside Mt. Rainier National Park running between Paradise to the southeastern entrance of Mt. Rainier National Park where it intersections with SR 123, Cayuse Pass. Closes seasonally during the winter months.

**STATE ROUTE 123/CAYUSE PASS** – Cayuse Pass connects to Chinook Pass and White Pass on the east side of Mount Rainier National Park. The Cayuse Pass summit is at the junction of State Routes 123 and 410. The 4,675-foot-high pass is about five miles west of the Chinook Pass summit. Closes during the winter months due to snowfall.

**SUNRISE ROAD** – Sunrise Road is accessed via SR 410. The 15 mile road to Sunrise opens by late June or early July through mid September. In late September, the road to Sunrise closes nightly at the junction with White River Campground and reopens each morning as conditions permit. The entire road to Sunrise is closed for winter in mid-October or earlier with the first heavy snowfall.

**MOWICH ROAD** – The 16-mile Mowich Lake Road runs between the town of Carbonado and the Mowich Lake Campground inside Mt. Rainier National Park. The road is primarily gravel with some sections of difficult terrain. Road closes mid-October or with the first snowfall for the winter season.

#### **HISTORICAL SNAPSHOT**

Long before European explorers, Mt. Rainier was known as Talol, Takhoma, Tahoma and other names by Northwest American Indians who frequented it to gather wild huckleberries and hunt game.

Captain George Vancouver penned the name Mount Rainier after his friend, Rear Admiral Peter Rainier, upon observing the mountain on May 8, 1792.

One of the first recorded white explorers to Mt. Rainier was Dr. William Tolmie in 1833.

The first known successful summit climb was by Hazard Stevens and P.B. Van Trump in 1870.

James and Virinda Longmire built the first hotel on the mountain Longmire's Mineral Springs Resort in 1890. That same year, Fay Fuller, a school teacher, was the first white woman to climb Rainier.

Mount Rainier National Park was the fifth park established in the system by an Act of Congress on March 2, 1899, under President McKinley.

#### PARKS, NATIONAL FOREST & WILDERNESS AREAS

Mount Rainier National Park, covering 235,612 acres, includes such well-known sites as Paradise, Sunrise at 6,400 feet, the highest point in the park accessible by car, Longmire, Ohanapecosh, Grove of the Patriarchs, Tipsoo Lake, 25 named glaciers, and wildflower carpeted sub-alpine meadows.

Bordering the national park are the Gifford Pinchot National Forest, Mt. Baker Snoqualmie National Forest and Wenatchee National Forest, as well as the Wilkeson, Norse Peak, Clearwater, William O. Douglas, Tatoosh and Glacier View wilderness areas. Goat Rocks Willderness borders both the Tatoosh and William O. Douglas wilderness areas.



#### **UNIQUE ATTRACTIONS**

Trails for all ability levels – An established and well-maintained trail system within and outside the park offers varying levels of difficulty, diverse terrain and many scenic vistas. More renowned trails include the Pacific Crest National Scenic Trail, which skirts the park's east boundaries, and the Wonderland Trail, which circumnavigates Mt. Rainier. There are 240 miles of maintained trails within the park itself. A selection of hikes can be accessed at <u>VISITRAINIER.COM</u>.

**MOUNT TAHOMA TRAILS ASSOCIATION HUT-TO-HUT TRAIL SYSTEM** – The nation's most extensive no-fee hut-to-hut system trail, offers 50 miles of trails, 20 of which are groomed, three huts and a yurt. Designed for use by cross-country skiers during the snowy months, the trail is enjoyed by mountain bikers and hikers during the rest of the year. The system is best accessed from Hwy. 706 — one mile west of Ashford.

**CRYSTAL MOUNTAIN RESORT** – The Mt. Rainier region boasts some of the best snow in the west with 350 inches of average annual snowfall on Crystal Mountain, the largest ski area in Washington. The new Mt. Rainier Gondola, is a scenic 10-minute ride to breathtaking views of Mt. Rainier and surrounding peaks. Washington's highest restaurant, the Summit House, is located next to the gondola.

**AREA LAKES & WATERWAYS** – There are five major rivers the Carbon, White, Cowlitz, Nisqually and Puyallup which originate from Mt. Rainier and more than 100 waterfalls in the park alone.

**FLORA & FAUNA VIEWING OPPORTUNITIES** — With extensive wilderness lands, national forests and protected national park habitat, the Mt. Rainier region supports an abundance of wildlife. The Oak Creek Feeding Station in the Naches Ranger District (east of White Pass, near the intersection of Hwy. 12 and Hwy. 410) provide easy viewing of elk and mountain goats during feeding times in the winter months and other opportunities year round. On rocky slopes within and outside the national park, marmots can often be spotted. In all, fifty species of mammals make their homes in the park. Bird populations are plentiful with 130 species spotted within the park; abrupt elevation changes allow for observable vertical migrations. The environs also support a profusion of wildflowers in sub-alpine meadows.

NORTHWEST TREK WILDLIFE PARK – Northwest Trek is a 725-acre wildlife park tucked away in the forest near Mt. Rainier. Here you can view over 200 North American animals along its beautiful, winding walking trails. The varied habitats of Northwest Trek create a scenic landscape with lakes, meadows, forests and streams. A fan favorite is the 55-minute tram tour of the 435 acre free-roaming area of the park. Spot animals grazing in fields, wandering in the forest, and possibly right outside your seat on the tram. Zip Wild! at Northwest Trek offers five exhilarating zip line/challenge courses run through Northwest Trek's breathtaking tree canopy.

MT. RAINIER RAILROAD & MUSEUM – Passengers enjoy a steam train ride ride through the forest and across the glacial fed Upper Nisqually River to a museum located in Mineral, Washington. Exhibits at the museum offer a chance to explore a comprehensive collection of steam logging locomotives and discover the stories behind the men and women that pioneered life in railroad logging camps in the early to mid 1900's.

**PIONEER FARM MUSEUM & OHOP INDIAN VILLAGE** – In Eatonville, Pioneer Farm is a "hands on" homestead built in 1887 with a multitude of activities for adults and children, including overnight programs. The farm offers a tour where children can do the chores that pioneer children would have done in the log activity cabin including grinding grains, churning cream, scrubbing laundry, and carding wool.



#### **EXTREME RECREATION AND EVENTS**

**SUMMIT CLIMBS** – Most frequently summit attempts are made from the southeast. Climbers cross the Ingraham glacier out of Camp Muir to Disappointment Cleaver to meet up with the Emmons Glacier. This technical climb requires excellent physical health and experience. Guides are recommended, especially for first time climbers. Attempts to summit are also made from the northeast, up the Emmons Glacier from Camp Shurman.

**RAMROD** – "Ride Around Mountain Rainier in One Day" offers a challenging 154-mile road bike ultra-marathon to a limited field of riders. The course features 10,000 feet of climbing.

**CRYSTAL MOUNTAIN RESORT** – Competitive ski and snowboard events are hosted each year at Crystal Mountain Resort. Dogs are welcome at Crystal Mountain Resort

**WONDERLAND TRAIL** – The Wonderland Trail Adventure (93 miles circumnavigating Mt. Rainier) is a serious trek to be considered only by skilled and trained individuals. The trail is a distinguishing feature of Mount Rainier National Park. Today's hikers find the 93 mile Wonderland to be one of the best ways to explore Mount Rainier National Park. The trail passes through major life-zones of the park, from lowland forests to subalpine meadows of wildflowers. Passing swift rivers, the trail leads to commanding views of Mt. Rainier cloaked in icy glaciers. As the trail circles the mountain, hikers witness the varied faces of Mt. Rainier, carved by 25 named glaciers.

#### OTHER KEY REGIONAL EVENTS

WINTER CARNIVAL — White Pass, March
SUNRISE SERVICE ON EASTER SUNDAY MORNING — Crystal Mountain, March or April
MOUNTAIN FESTIVAL — Packwood, May
PACIFIC NORTHWEST SCOTTISH HIGHLAND GAMES AND CLAN GATHERING — Enumclaw, July
LOGGERS' JUBILEE — Morton, August

#### **MOUNTAIN COMMUNITIES IN THE RAINIER REGION**

**ASHFORD**, located six miles from the Nisqually entrance to Mount Rainier National Park on Hwy. 706, is a mountain community and base camp for climbing Mt. Rainier with outfitters, shops, restaurants and many lodging options, as well as host to several family-friendly events and celebrations.

**CARBONADO** – Carbonado was a company boom town in the Carbon River Valley when growing towns such as Tacoma and Seattle were being settled. Many of the houses originally built by company builders still line main street. Today the population of about 600 enjoy the rural character and remote location on Hwy 165 near the Carbon River Entrance of Mt. Rainier National Park.

**CRYSTAL MOUNTAIN** – The Mt. Rainier region boasts some of the best snow in the west with 350 inches of average annual snowfall on Crystal Mountain, the largest ski area in Washington. During the summer, miles of hiking and biking trails and guided horseback rides showcase the best this area has to offer in a relaxing, safe atmosphere. An 18-hole disc golf course spans the mountain top-to-bottom, and frequent weekend events bring live music to the hillsides. The Mt. Rainier Gondola, is a scenic 10-minute ride to breathtaking views of Mt. Rainier and surrounding peaks. Washington's highest restaurant, the Summit House, is located next to the gondola.



**ELBE**, located on Hwy. 7 is home to the popular Mt. Rainier Railroad & Museum and legendary "scale burgers." The Mt. Rainier Railroad & Museum offers excursions as tour trains depart Elbe and pass through forest and meadows, next to clear mountain streams and over tall wooden trestles before arriving at the Mineral Logging Museum. Passengers explore the exhibits and the will see the most comprehensive collection of steam powered logging locomotives in North America before taking the return trip back to the Elbe depot. Elbe is also home to the Elbe Church, placed on the National Registry of Historic Places and offers day retreats and weddings for small groups of no more than 43 people.

**ENUMCLAW** is an ideal basecamp for fun in the mountains. Area lakes and streams provide lucrative fishing opportunities, while miles of nearby hiking trails delight backpackers and campers. A wide variety of independently owned restaurants and shops can be found downtown. The area also offers U-cut tree and U-pick berry farms. Enumclaw offers events throughout the year including the Mutual of Enumclaw Stage Race in May and the Scottish Highland Games held each July. Less than an hour from Seattle, Enumclaw is a year-round destination.

**GREENWATER** is located west of Crystal Mountain on State Route 410. This small, eclectic town lies in a densely forested area surrounded by designated wilderness areas including Norse Peak, Clearwater, Mount Rainier, William O. Douglas, Tatoosh and the Glacier View Wilderness areas. Look for family owned and operated eateries, espresso shops and Wapiti Woolies, which is well-known for their hand-crafted hats.

**WILKESON** – A trip to this community offers visitors a rare opportunity to take an authentic step back in time to the rich heritage and culture of the 19th century Pacific Northwest. Once known as the roughest mining town west of Butte, Montana, Wilkeson offers attractions including a look at the historic Wilkeson Elementary School, the coke ovens and the Wilkeson Sandstone Quarry.

#### **RESOURCES**

NATIONAL PARK SERVICE

U.S. DEPARTMENT OF THE INTERIOR, U.S. GEOGRAPHICAL SURVEY
WIKIPEDIA

#### **MEDIA CONTACT:**

Julie Johnson Public Relations for Visit Rainier (253) 347-1414

Email: JULIEJOHNSON@VISITRAINIER.COM



## NAVIGATING MT. RAINIER

Getting one's arms around Mt. Rainier can be a challenge. Not only are there some 2,800 square miles of ground to cover but there are also a myriad of attractions and recreational opportunities. In order to help visitors better navigate 'The Mountain,' Visit Rainier has launched a comprehensive website visitrainier.com, which is maintained by working closely with the National Park Service and area visitor information centers to make planning a day trip, weekend getaway or multi-week vacation easier.

#### FEATURES OF THE VISIT RAINIER (VISITRAINIER.COM) WEBSITE INCLUDE THE FOLLOWING:

Online lodging availability;

Detailed activities (including hiking), lodging, dining and shopping information;

Trip planning information;

News and events;

Maps and driving directions;

Mailing list sign up;

Press releases.

Visit Rainier also provides trip-planning services at 877.270.7155 or by e-mailing INFO@VISITRAINIER.COM.

Visitor information centers are located in gateway communities to the National Park and within the park itself as follows:

#### **VISITOR INFORMATION CENTERS OUTSIDE THE PARK**

#### ${\bf MOUNT\ RAINIER\ VISITOR\ CENTER\ AT\ ASHFORD\ |\ WHITTAKER\ MOUNTAINEERING}$

30027 SE 706 E, Ashford, WA 98304 (877) 617-9950

#### SILVER CREEK GUARD STATION

69211 SR 410 E Enumclaw, WA 9802 (360) 663-2284 Open only in the summer

#### **ENUMCLAW CHAMBER OF COMMERCE**

1421 Cole St. Enumclaw, WA 98022 (425) 652-0359



## NAVIGATING MT. RAINIER

#### **VISITOR INFORMATION CENTERS INSIDE THE PARK**

#### LONGMIRE MUSEUM VISITOR INFORMATION CENTER | INFO

Near the Nisqually entrance to the park (360) 569-6046

#### HENRY M. JACKSON MEMORIAL VISITOR CENTER AT PARADISE | INFO

(360) 569-6036

#### **OHANAPECOSH VISITOR CENTER | INFO**

(360) 569-6046

#### SUNRISE VISITOR CENTER | INFO

(360) 663-2425

#### **WILDERNESS AND CLIMBING INFORMATION CENTERS:**

#### LONGMIRE WILDERNESS INFORMATION CENTER | INFO

(360) 560-2211, ext. 4453

#### CARBON RIVER RANGER STATION | INFO

(360) 829-9639 Call for hours

#### PARADISE GUIDE HOUSE / CLIMBING INFORMATION CENTER | INFO

(360) 569-6009

#### WHITE RIVER WILDERNESS INFORMATION CENTER | INFO

(360) 569-6030

For the most current park information, please visit:

WWW.NPS.GOV/MORA/PLANYOURVISIT/HOURS.HTM



### NAVIGATING MT. RAINIER

#### THE NORTHWEST'S FAVORITE RECREATIONAL PLAYGROUND

**MT. RAINIER, WA** – An increased interest in Mt. Rainier's recreational offerings as well as renewed appreciation of this national treasure is making 2016 the year to visit this iconic mountain.

Visitors to the region can create many different vacation experiences combining leisurely sightseeing with hiking or more extreme adventures such as intense guided climbs to Mt. Rainier's 14,410-foot summit and multi-day treks on its Wonderland Trail. Some of the finest cross-country and downhill skiing in the Pacific Northwest, snowboarding, snowshoeing and sledding draw people to snow-covered slopes from November through April. Snow enthusiasts can play even longer at Crystal Mountain Resort thanks to the Mt. Rainier Gondola, installed in 2011.

In the summer, broad mountain meadows are blanketed in wildflowers, reflections of snowy mountain peaks can be seen in crystal clear lakes, moss-laden old growth forests come to life with play-of-light, bird song and the babble of streams.

Other memorable options include rides onboard the Mt. Rainier Railroad & Museum, horseback adventures, the 715-acre

Northwest Trek Wildlife Park, and visits to interpretive centers within the national park.

Wildlife viewing is popular year round. Deer and elk can often be seen grazing along the roadsides. Marmots are spotted scampering on sub-alpine slopes and mountain goats high on rock outcroppings. Other small mammals and hundreds of species of birds also inhabit the area's varied ecosystems.

Overnight guests can choose from a range of lodging and dining options including the Mount Rainier National Park's two historic inns, one at Paradise and the other at Longmire. Mountain vacation homes, cozy cabins, inns, lodges, and rejuvenating spas can be found in surrounding mountain communities inclusding Ashford, Carbonado, Crystal Mountain, Enumclaw and Greenwater.

On weekends during the summer, visitors to the Sunrise/Greenwater area can enjoy spectacular views at an elevation of 6,872 feet while dining at Crystal Mountain's Summit House Restaurant. Other favorite restaurants include the Alpine Inn Restaurant at Crystal Mountain, Alexander's Lodge and Copper Creek Restaurant, both in Ashford, as well as the dining rooms at the historic inns within the national park.

Mt. Rainier — the Northwest's signature natural icon — was preserved by the creation of Mount Rainier National Park in 1899, a short ten years after Washington received statehood. It is one of the country's first five national parks. The Mt. Rainier region encompasses some 2,800 square miles including the Park, the mountain communities of Ashford, Carbonado, Crystal Mountain, Elbe, Enumclaw, Greenwater and Wilkeson.

For vacation planning, itinerary building, lodging reservations, weather and road conditions, festival/event and destination information and last-minute lodging deals, visit <u>VISITRAINIER.COM</u>.



# **CONTACT US**

for more
INFORMATION
please call or email

(253) 347-1414 or juliejohnson@visitrainier.com





# NOTES



# NOTES



# VISIT RAINIER

the official site of mt.rainier tourism

Y

f

O

P

#visitmtrainier

visitrainier

#visitmtrainier

#visitrainier

WWW.VISITRAINIER.COM